
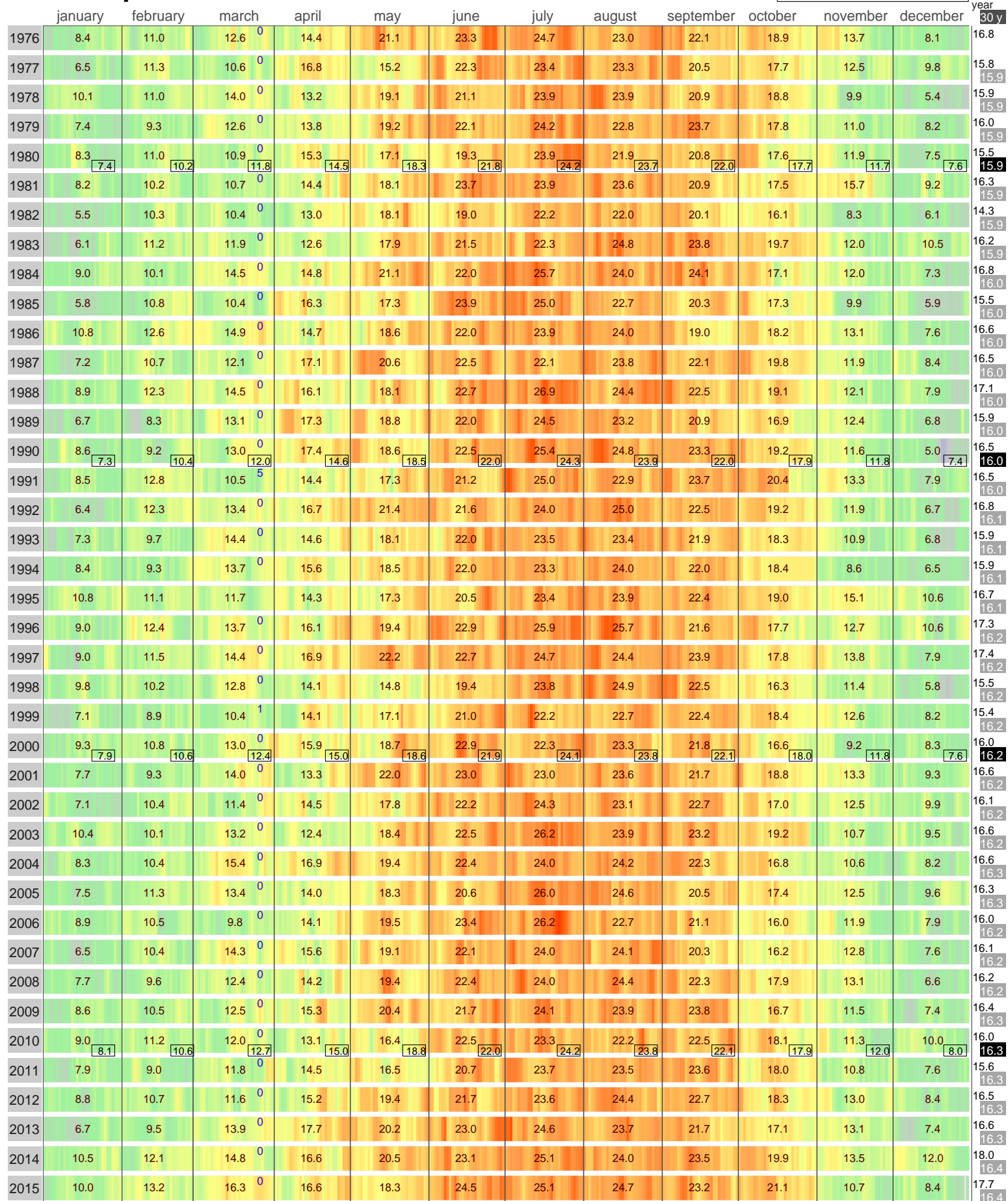



Mean Temperature

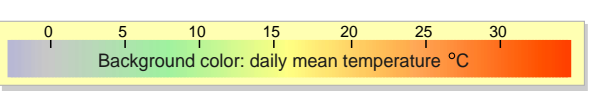
SACRAMENTO California - United States

WBAN: 23232 Height: 38.50 N 6 m 121.50W 



Extremes	24.4 24 2014	24.4 15 1977	31.1 26 1988	35.0 30 1996	40.6 28 1984	42.2 28 2009	44.4 18 1988	43.3 10 1996	42.2 4 1988	40.0 2 2001	29.4 3 1976	22.8 2 2011	
^Tx	15.6 1 1997	14.4 8 2015	14.4 7 1986	17.8 30 2013	21.7 15 2008	22.8 24 1976	25.6 23 2006	22.2 7 1983	22.2 18 1984	18.9 3 1990	16.7 16 1981	14.4 31 1996	in
^Tn	2.2 1 1983	6.7 3 1989	6.1 2 1976	10.0 1 1982	13.3 18 1991	16.7 30 1982	19.4 2 1980	18.9 29 2000	15.6 16 1977	12.2 31 2003	5.6 16 1982	1.1 21 1990	40
vTx	0.6 1 1976	5.6 1 1976	4.4 1 1976	3.3 1 1976	11.7 1 1976	9.4 1 1976	12.2 1 1976	15.6 1 1976	15.6 1 1976	7.8 16 1984	2.8 16 1982	-1.1 2 1976	years
vTn													

Hellmann Winter Number 
 Daily data taken from:
[NOAA National Climatic Data Center](#)



Monthly averages taken from the Monthly Summaries of the Global Historical Climatology Network - Daily (GHCN-D) NOAA National Climatic Data Center.

Note: all stations are located at airports. Trends can be effected by changes in the surroundings.

Calculation and Graphics: © Bart Vreeken, [LogboekWeer.nl](#)